# HARRY JEROME NEIGHBOURHOOD LANDS

#### WHO WE ARE

We are a local North Shore company.

We are proud of our over 30 years of being part of the North Shore community.



Lynn Creek Apartments, DNV



Lynn Valley Centre, DNV



City of North Vancouver Operations Centre



## HARRY JEROME NEIGHBOURHOOD LANDS DARWIN'S PUBLIC ENGAGEMENT PROCESS

#### ONGOING ENGAGEMENT PROCESS

- 2017 (Nov/Dec): Online Survey (287 surveys; 215 comments)
- 2017 (Dec): Open House (97 attendees; 54 comments)
- 2017 (Dec): 3 Pop-up Info Sessions
- 2018 (Feb): Rezoning + OCP Amendment submission
- 2018 (April): Town Hall (134 attendees; 57 comments)
- 2018 (Jan-Jun): Individual Stakeholder Meetings (ongoing)
- 2017+ (Oct ): Dedicated website, project email, Social Media, etc. (ongoing)

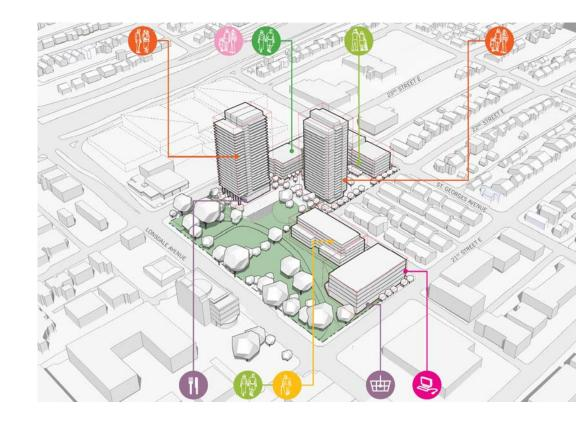




#### WHAT WE HAVE HEARD:

Improve + expand public community amenities HOW WE HAVE RESPONDED:

- ✓ Support for a new 2.35 acre City Park
- ✓ Provide a new childcare facility
- ✓ Add new retail and office space (jobs)
- ✓ Retain majority of the existing heritage trees
- ✓ Integrate the City's Green Necklace

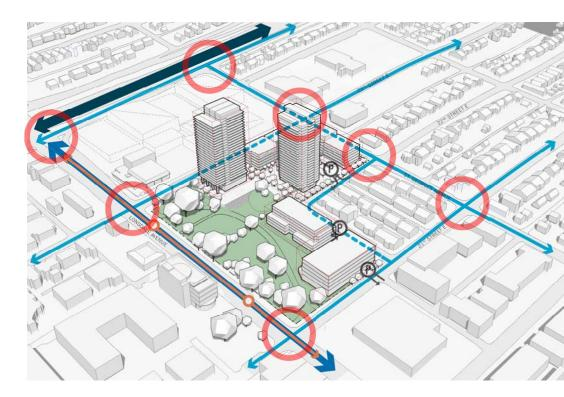


#### WHAT WE HAVE HEARD:

#### Manage Transportation + Traffic

#### HOW WE HAVE RESPONDED:

- ✓ Comprehensive traffic analysis
- ✓ Upgrades for transit improvements (B-Line Bus)
- ✓ Upgrades to major intersections & roads
- ✓ Provide sufficient parking for development
- ✓ Improve cycling & pedestrian routes and facilities

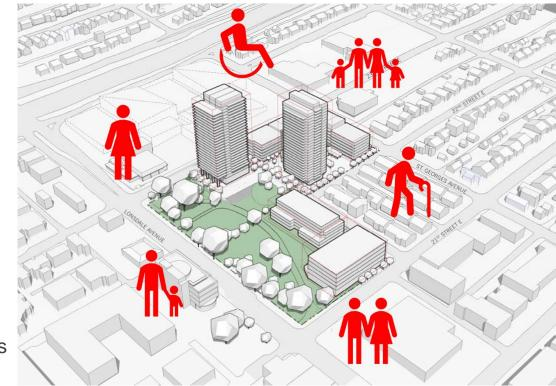


#### WHAT WE HAVE HEARD:

Provide a diversity of housing

HOW WE HAVE RESPONDED:

- ✓ Non-profit rental housing 80 homes
- ✓ Seniors rental (assisted living) 100 homes
- ✓ Market rental housing 125 homes
- ✓ Leasehold condominiums 485 homes
- ✓ 25% Adaptable LvI 2; 100% aging-in-place features
- ✓ 45% designed for families (3 or more people)

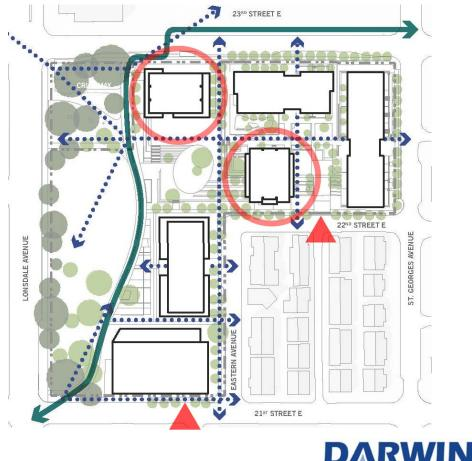




#### WHAT WE HAVE HEARD:

Minimize impacts to surrounding neighbourhood HOW WE HAVE RESPONDED:

- ✓ Stepped buildings to reduce shadows + overlooks
- ✓ Increase green setbacks to neighbours
- ✓ Provide public access through and across site
- ✓ Locate main parkade entrances for minimum impact
- ✓ Locate taller buildings to the north
- ✓ Reduced towers from 3 to 2 due to impact on neighbours



## HARRY JEROME NEIGHBOURHOOD LANDS OVERVIEW OF PROPOSAL – LOCATION

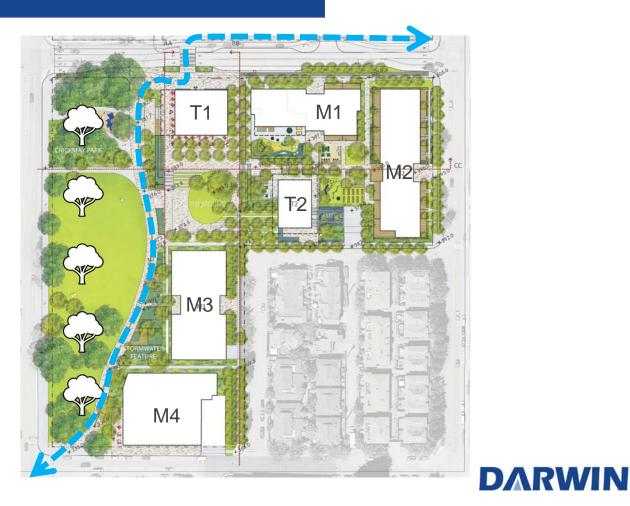
#### HJNL IDENTIFIED AS LOCATION FOR DENSITY IN THE OFFICIAL COMMUNITY PLAN:

- Node #1 = Lower Lonsdale
- Node #2 = Central Lonsdale
- Node #3 = Upper Lonsdale

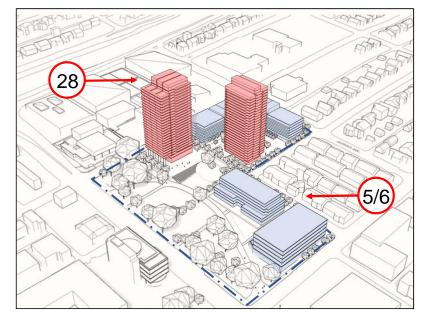


## HARRY JEROME NEIGHBOURHOOD LANDS OVERVIEW OF PROPOSAL – SITE PLAN

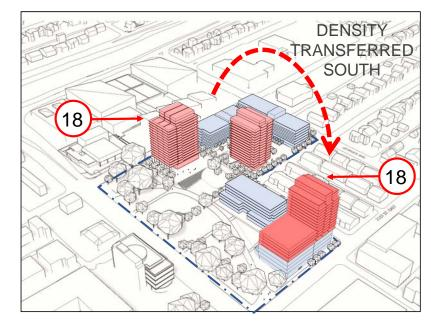
- T1/T2 = Market Condominium
- M1 = Non-Profit Housing + Childcare
- M2 = Rental Housing
- M3 = Seniors Rental Housing
- M4 = Retail, Medical/Dental Office
  - = Enhanced City Park
  - = Integrated Green Necklace



#### HARRY JEROME NEIGHBOURHOOD LANDS 28 vs. 18 STOREY TOWERS - COMPARISON



2 TOWERS @ 28 STOREYS; 2.5 FSR



3 TOWERS @ 18 STOREYS; 2.5 FSR



## HARRY JEROME NEIGHBOURHOOD LANDS DENSITY COMPARISON – LONSDALE AVENUE

PROJECT / OWNER	OCP DENSITY (2002 OCP)	APPROVED DENSITY (FSR)
Local / Anthem (2007; @ 17 <sup>th</sup> St.)	2.6 FSR	2.6 FSR
Prescott / Wesgroup (2011; @ 13 <sup>th</sup> St.)	2.6 FSR	4.18 FSR
15 West / Citimark (2011; @ 15 <sup>th</sup> St.)	2.6 FSR	4.37 FSR
Centreview / Onni (2013; @ 13 <sup>th</sup> St.)	2.6 FSR	4.82 FSR
HJNL / CNV	2.5 FSR (2014 OCP)	2.5 FSR (proposed)

Source: Density Bonus and Amenity Contribution Policy: Policy Committee Follow Up, December 4, 2013



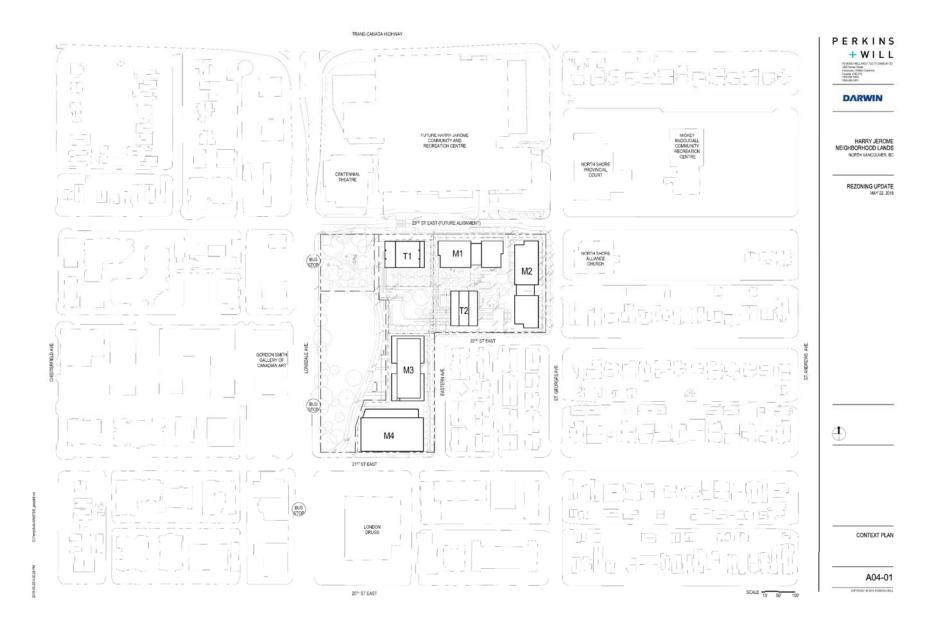
## HARRY JEROME NEIGHBOURHOOD LANDS COMMUNITY BENEFITS SUMMARY

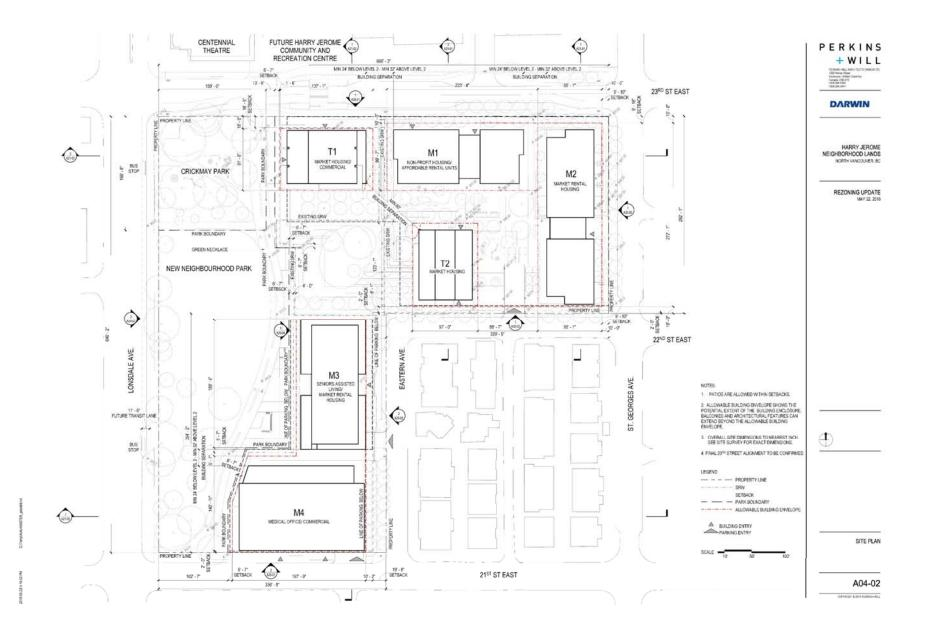
- ✓ New enhanced 2.35 acre City Park
- ✓ Non-profit childcare
- ✓ Non-profit housing
- ✓ Affordable rental housing
- ✓ Seniors rental housing
- ✓ Medical office building
- ✓ City retains long-term ownership of the land

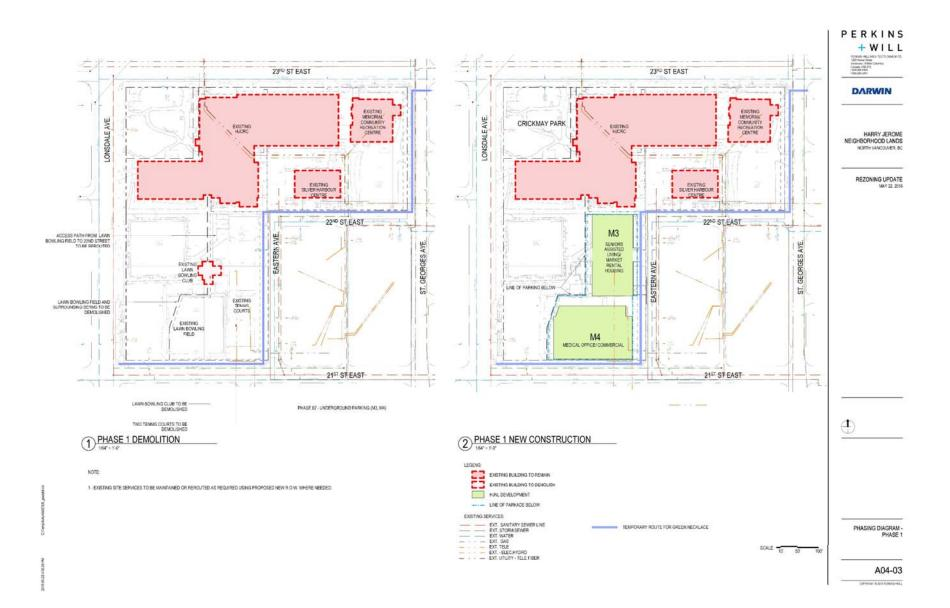


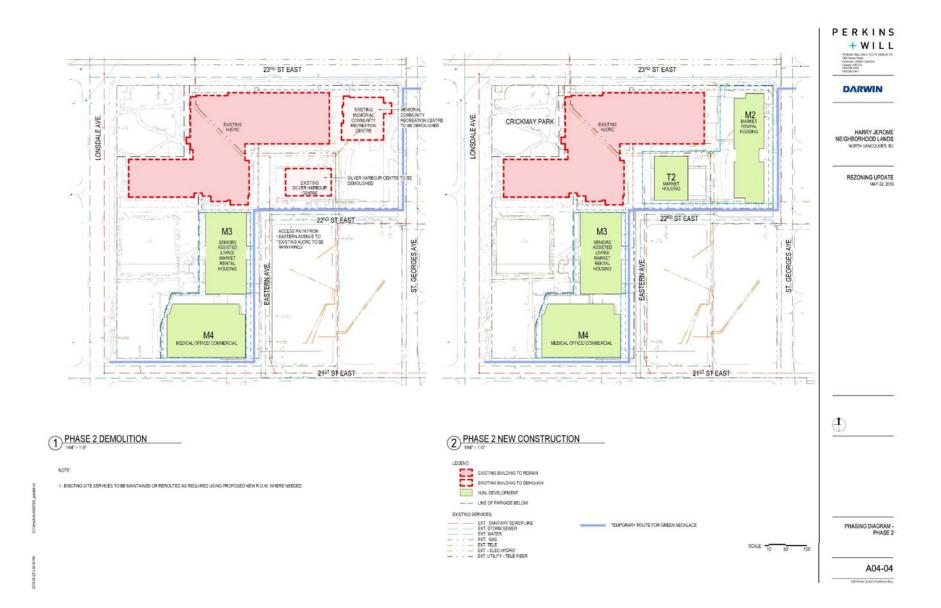
CONCEPT RENDERING - SEPTEMBER 2017



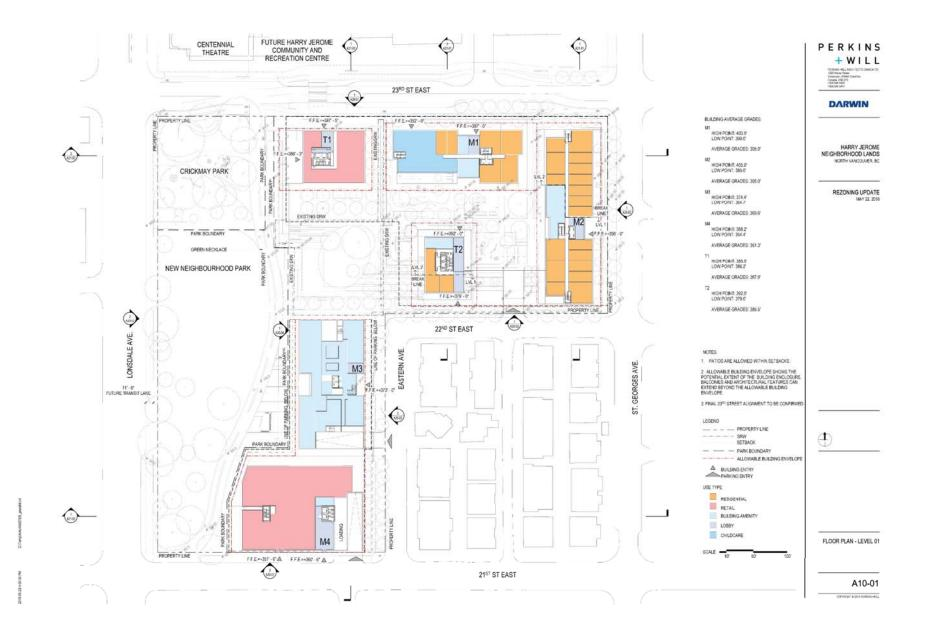


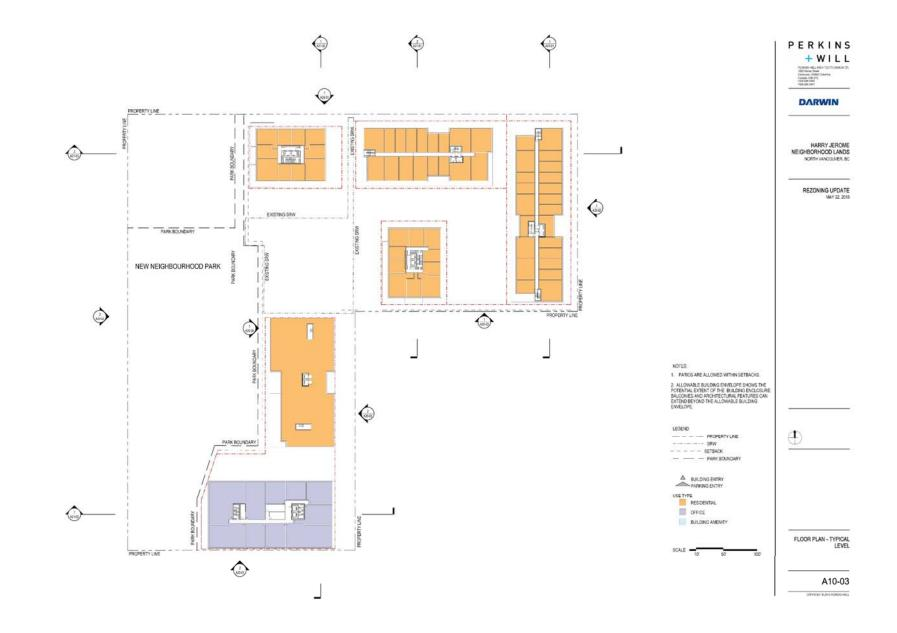


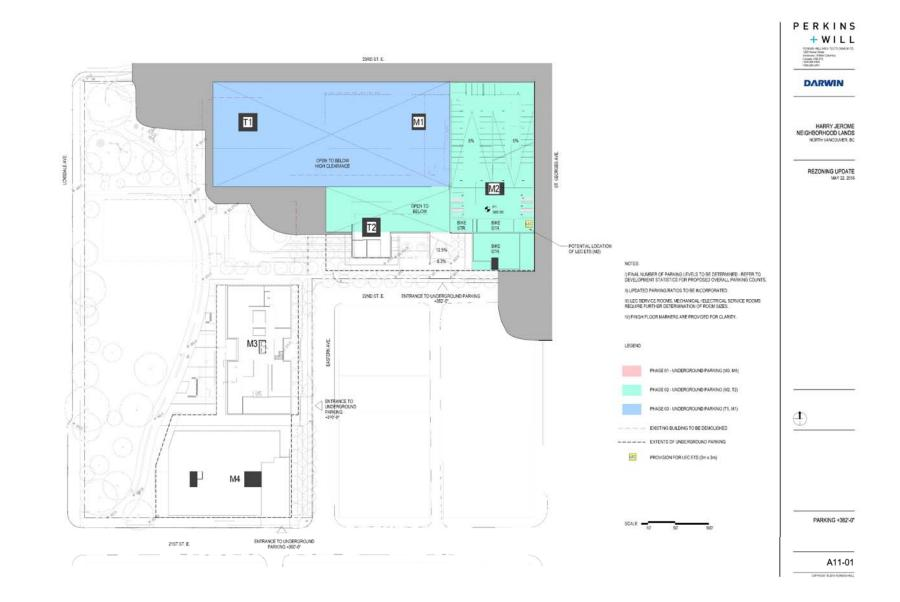


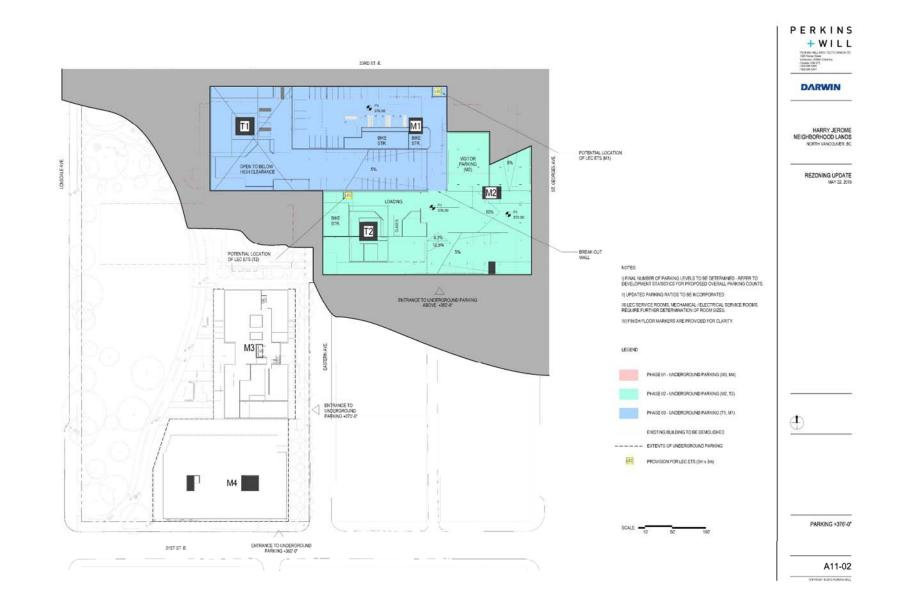


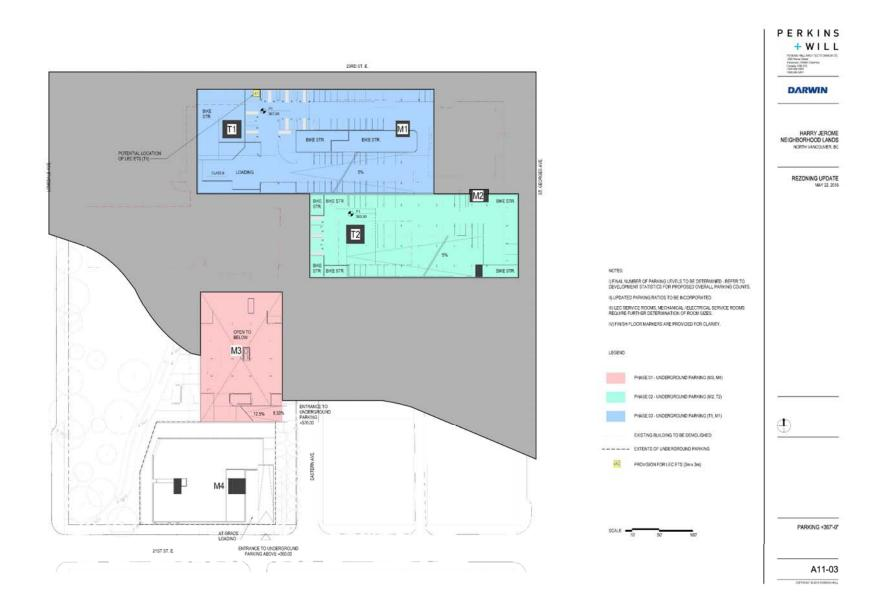









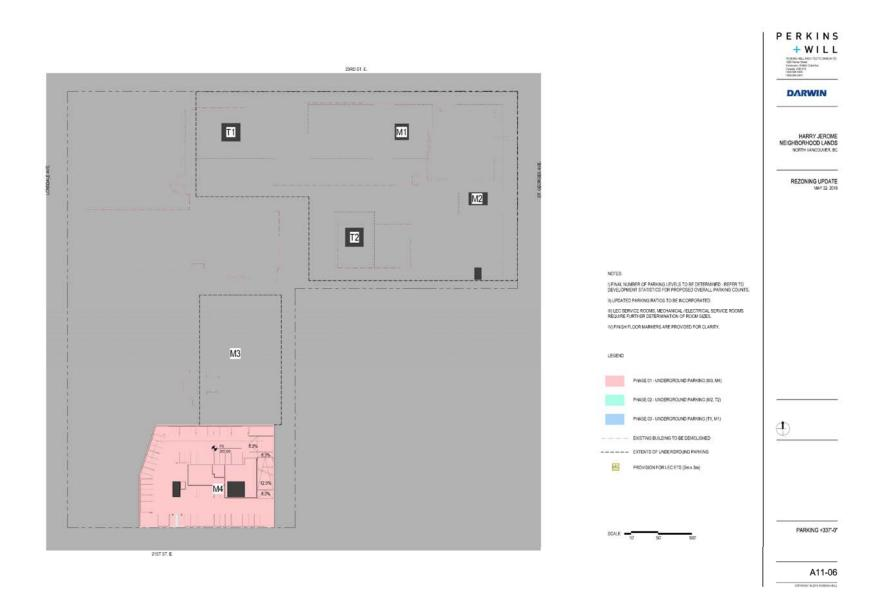




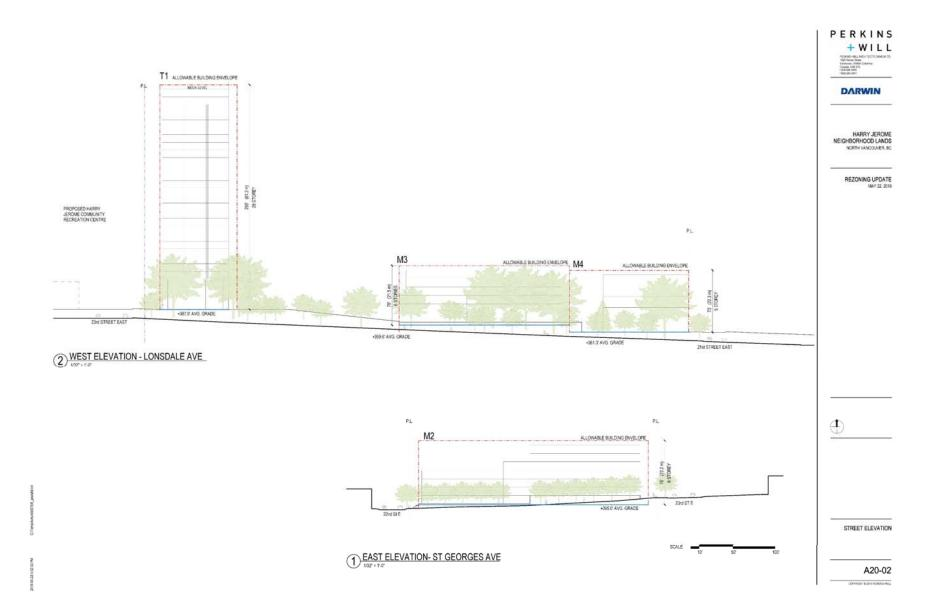


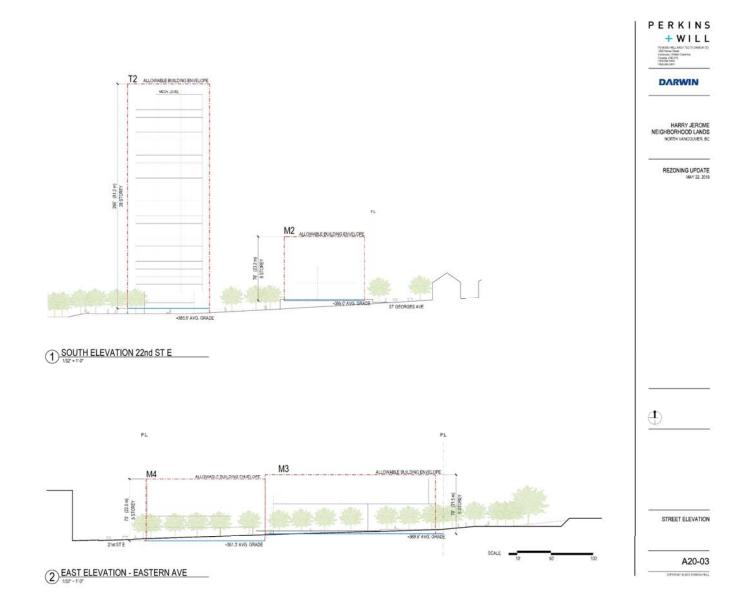


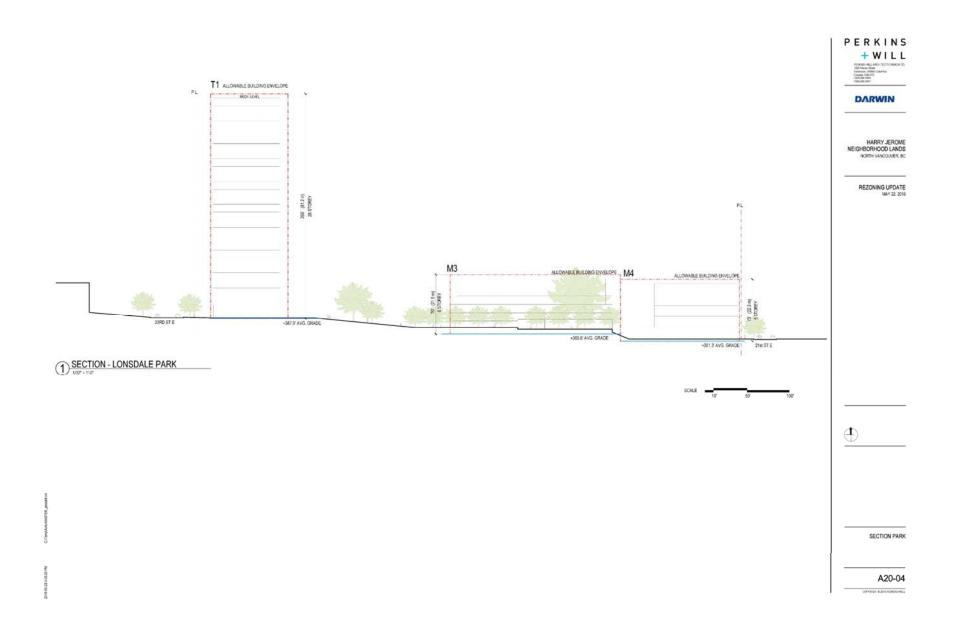


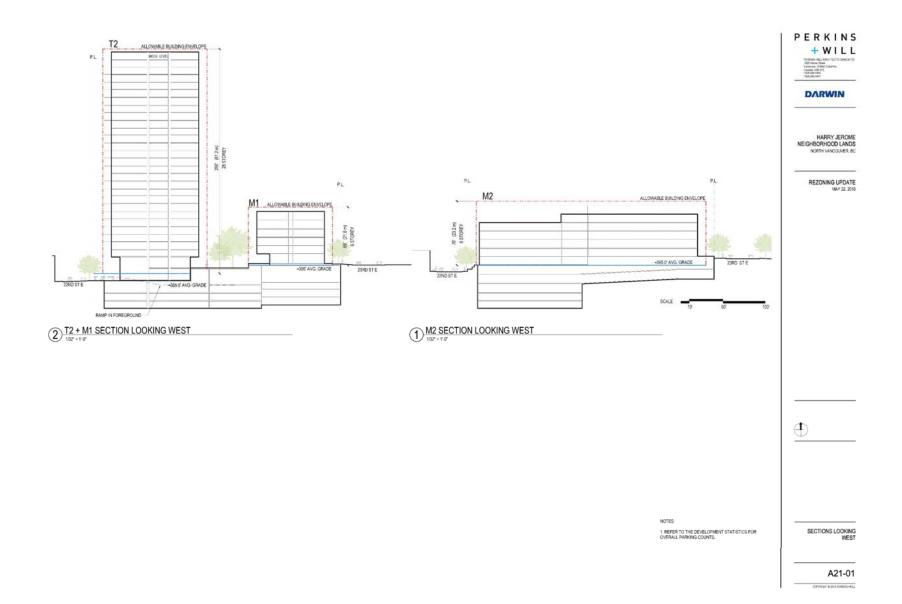


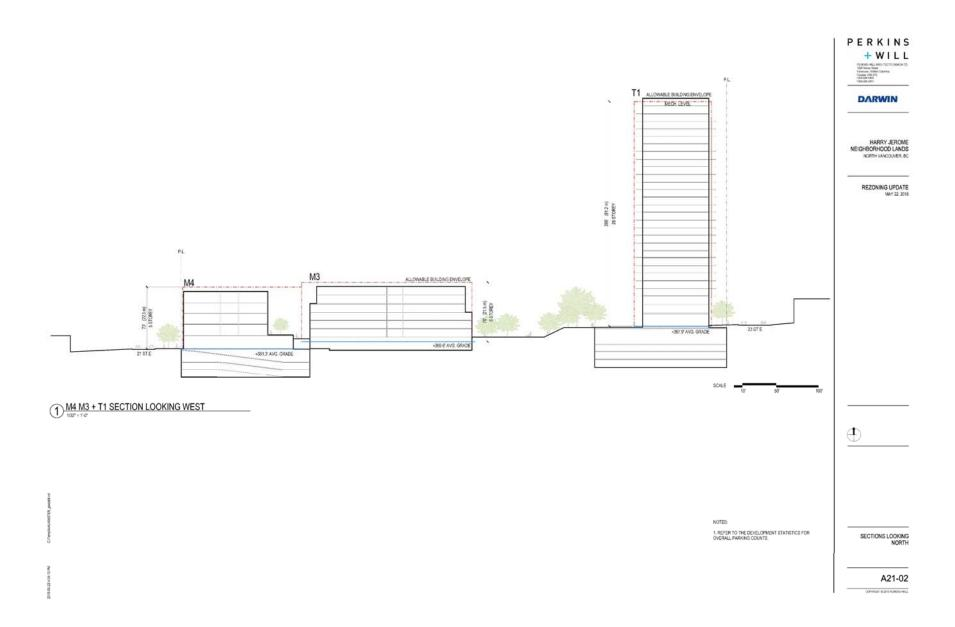


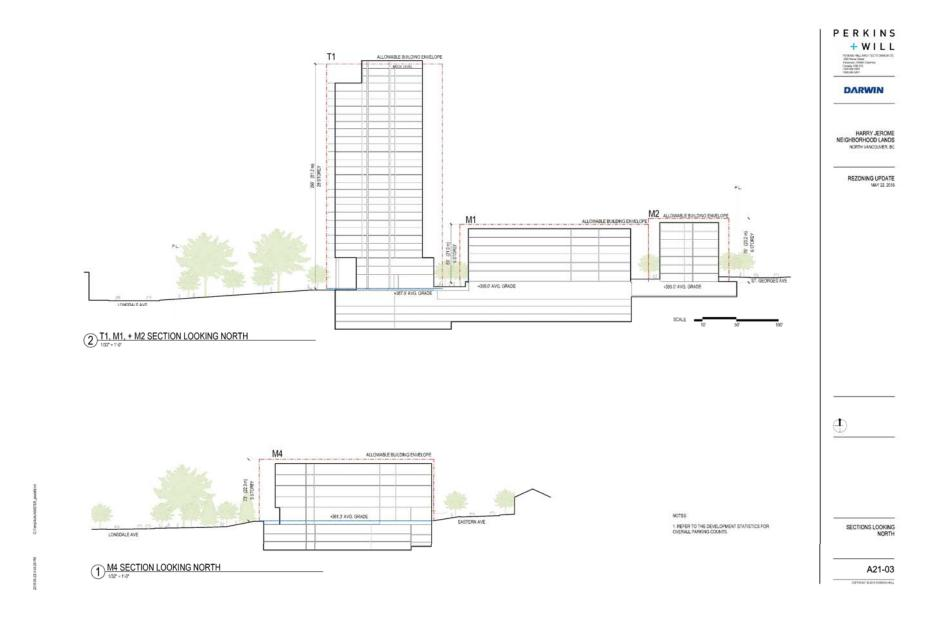


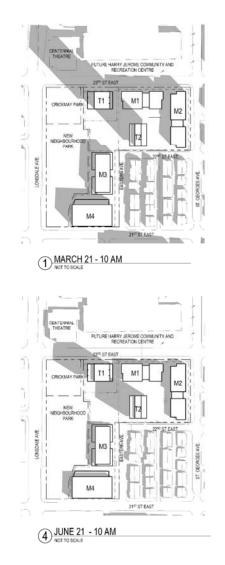






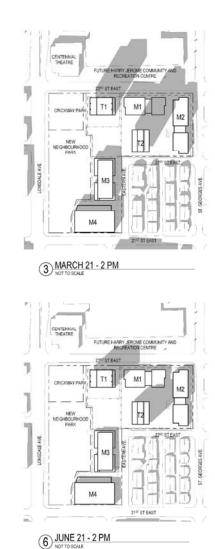








CENTENNIAL THEATRE FUTURE HARRY JEROME COMMUNITY AND RECREATION CENTRE





PERKINS +WILL

DOW STODIES

G03-01

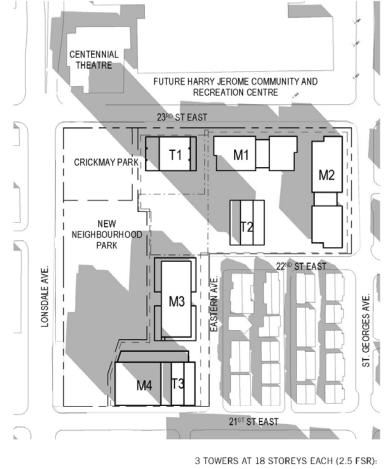


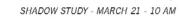




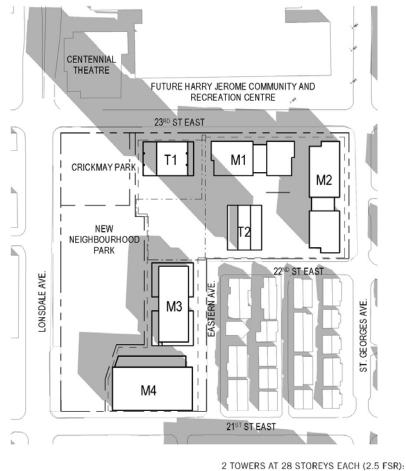


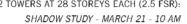


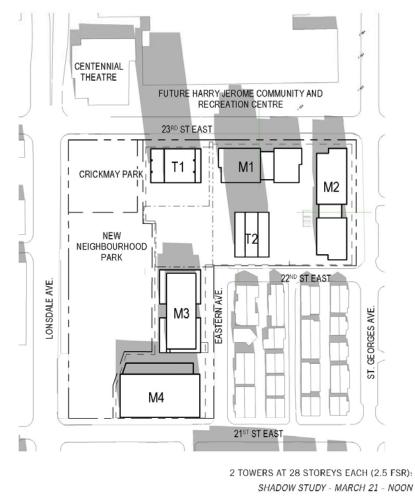


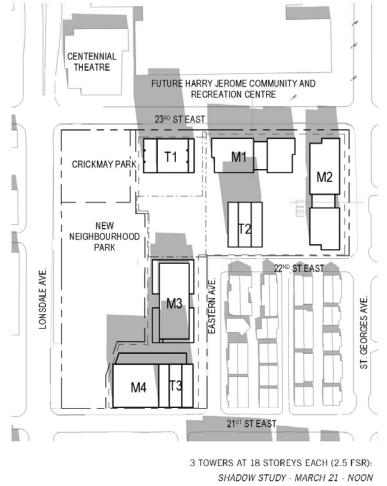


PERKINS+WILL



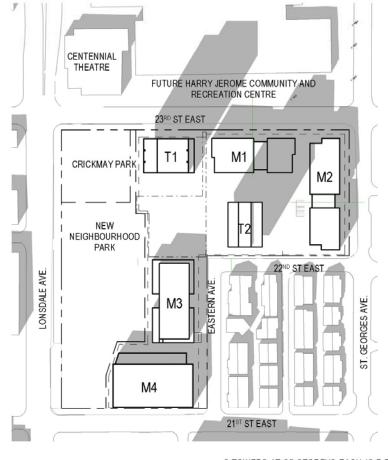


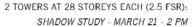




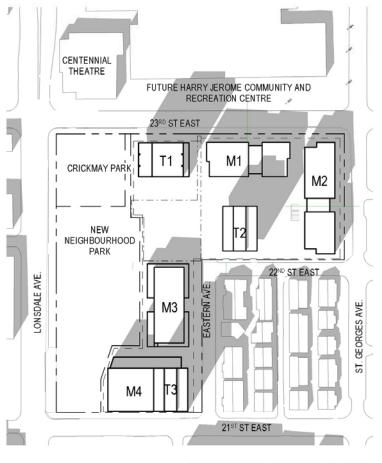
PERKINS+WILL

14

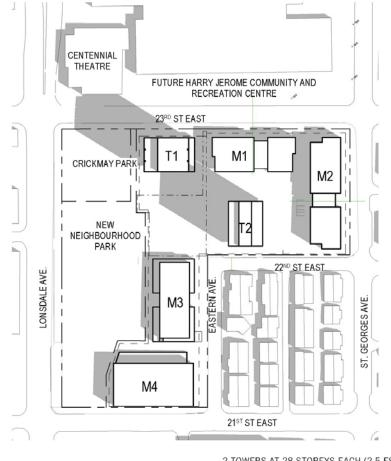








3 TOWERS AT 18 STOREYS EACH (2.5 FSR): SHADOW STUDY - MARCH 21 - 2 PM



2 TOWERS AT 28 STOREYS EACH (2.5 FSR): SHADOW STUDY - JUNE 21 - 10 AM

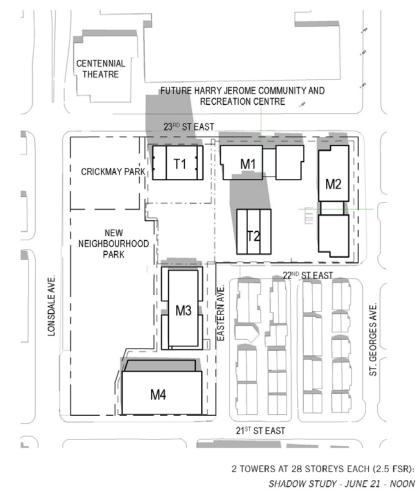


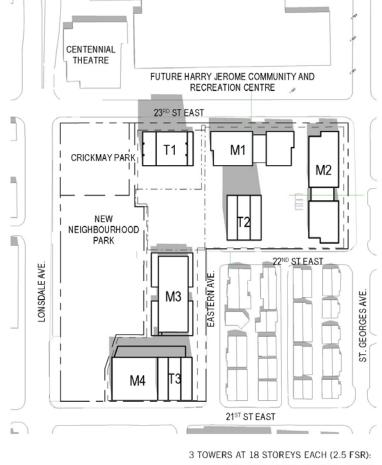
3 TOWERS AT 18 STOREYS EACH (2.5 FSR): SHADOW STUDY - JUNE 21 - 10 AM

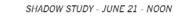


2018.06.11

1

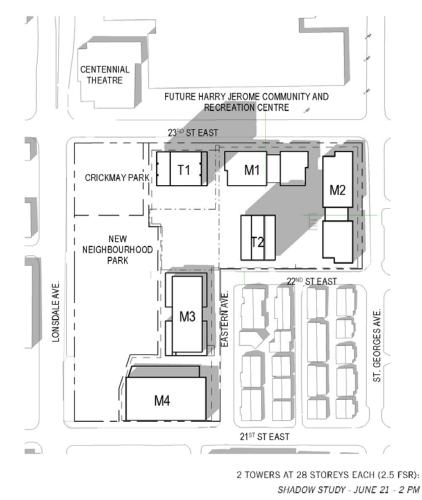


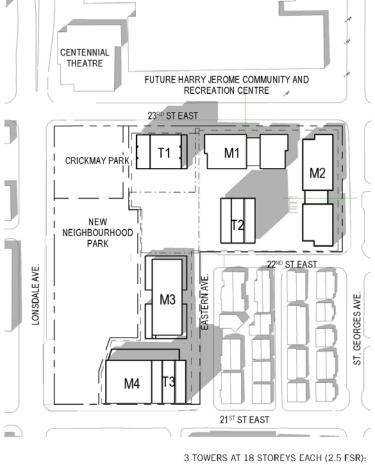






17





SHADOW STUDY - JUNE 21 - 2 PM

PERKINS+WILL

18