LONGSDALE AVE & E 17TH ST

NORTH VANCOUVER, BC ISSUED FOR REZONING

LANDSCAPE DRAWING INDEX

DRAWING INDEX		
SHEET No.	SHEET NAME	
L0.0	COVER SHEET AND DRAWING LIST	
L0.1	INSPIRATION & DESIGN RATIONALE	
L0.2	DIAGRAMS	
L1.0	SITE PLAN	
L1.1	LEVEL 2 LANDSCAPE PLAN	
L1.2	PLAZA PERSPECTIVE	
L1.3	LIGHTING PLAN	
L2.0	PLANT MATERIALS AND PLANT LIST	
L2.1	PLANTING PLAN LEVEL 1	
L2.2	PLANTING PLAN LEVEL 2	
L3.0	PRECEDENTS	
L3.1	MATERIALS & FURNISHINGS	

GENERAL NOTES

ALL LANDSCAPE ARCHITECTURAL DRAWINGS IN THIS PACKAGE SHALL BE READ IN CONJUNCTION WITH ALL OTHER LANDSCAPE ARCHITECTURAL DRAWINGS, DETAILS, SPECIFICATIONS, AND OTHER CORRESPONDANCE THAT MAY BE ISSUED DURING THE COURSE OF THE CONTRACT.

IF A DISCREPANCY OCCURS BETWEEN THE DRAWINGS AND THE SPECIFICATIONS OR ANY OTHER DOCUMENT ASSOCIATED WITH THE PROJECT, THE CONFLICT SHALL BE REPORTED IN WRITING TO THE LANDSCAPE ARCHITECT TO OBTAIN CLARIFICATION AND APPROVAL BEFORE PROCEEDING WITH WORKS.

THE CONTRACTOR SHALL VISIT THE SITE TO VERIFY THE TRUE EXISTING CONDITIONS. ANY UNCLEAR ISSUES SHALL BE CLARIFIED WITH THE LANDSCAPE ARCHITECT. NO CLAIM SHALL BE ALLOWED FOR EXTRAS WHICH MAY ARISE THROUGH NEGLECT OF THIS ADVICE.

ALL EXISTING INFORMATION IS BASED ON AVAILABLE RECORDS AND SHALL NOT BE CONSTRUED TO BE COMPLETE OR ACCURATE.

LAYOUT OF HARDSCAPE, SITE FURNITURE, SOIL, PLANTING, AND ALL OTHER MATERIALS IS TO BE STAKED OUT AND APPROVED BY THE LANDSCAPE ARCHITECT PRIOR TO INSTALLATION.

ALL PLANTING SHALL BE IN ACCORDANCE WITH CANADIAN LANDSCAPE STANDARD, LATEST EDITION.

ALL LANDSCAPE AREAS TO BE IRRIGATED WITH HIGH EFFICIENCY IRRIGATION SYSTEM.

THE CONTRACTOR IS RESPONSIBLE FOR DETERMINING THE EXISTENCE, LOCATION, AND ELEVATION OF ALL UTILITIES AND CONCEALED STRUCTURES, AND IS RESPONSIBLE FOR NOTIFYING THE APPROPRIATE COMPANY, DEPARTMENT OR PERSON(S) OF ITS INTENTION TO CARRY OUT ITS OPERATIONS.

CONNECT LANDSCAPE ARCHITECTURE INC. DOES NOT GUARANTEE THE EXISTENCE, LOCATION, AND ELEVATION OF UTILITIES OR CONCEALED STRUCTURES AT THE PROJECT SITE.

FINAL SELECTION AND APPROVAL OF ALL STREET TREES TO BE DONE BY THE CITY OF NORTH VANCOUVER.

PROJECT INFORMATION

ARCHITECT:

YAMAMOTO ARCHITECTURE INC.
CONTACT NAME: TAIZO YAMAMOTO
SUITE 202 - 33 EAST 8TH AVENUE
VANCOUVER, BC V5T 1R5
EMAIL:TAIZO@YAMAMOTOARCHITECTURE.COM
T: (604) 731-1127 EXT. 101

LANDSCAPE ARCHITECT:

CONNECT LANDSCAPE ARCHITECTURE
CONTACT NAME: DAVID STOYKO, MARINA ROMMEL
2305 HEMLOCK STREET
VANCOUVER, BC, V6H 2V1
EMAIL: DAVID@CONNECTLA.CA / MARINA@CONNECTLA.CA
PH: 604 681 3303



2305 Hemlock St, Vancouver BC, V6H 2V1 T 604 681 3303 F 604 681 3307 www.connectla.ca

CONNECT LANDSCAPE ARCHITECTURE INC.

DOES NOT GUARANTEE THE EXISTENCE,

LOCATION, AND ELEVATION OF UTILITIES AND /

OR CONCEALED STRUCTURES AT THE PROJECT

THE CONTRACTOR IS RESPONSIBLE FOR
DETERMINING THE EXISTENCE, LOCATION, AND
ELEVATION OF ALL UTILITIES AND / OR
CONCEALED STRUCTURES, AND IS
RESPONSIBLE FOR NOTIFYING THE
APPROPRIATE COMPANY, DEPARTMENT OR
PERSON(S) OF ITS INTENTION TO CARRY OUT ITS
OPERATIONS.

3 ISSUED FOR REZONING 20-12-22
2 ISSUED FOR REVIEW 20-12-16
1 ISSUED FOR REVIEW 20-11-09

Lonsdale Ave & E 17th St

East 17th St North Vancouver, BC

REVISIONS

Scale:	1:150
Drawn:	MR
Reviewed:	DS
Project No.	06-729

COVER SHEET

DESIGN INSPIRATION AND PRINCIPLES

CORNER PLAZA INSPIRED BY THE NORTH SHORE

The corner plaza along Lonsdale Ave and East 17th St is inspired by local natural materials and designed to highlight the unique character of the north shore.

The new design replaces the existing small corner seating area with a larger open community plaza with high quality materials inspired by nature. Pocket seating areas and a seatign deck planter nestled amongs trees give respite from the busy street corner. Shaded by a grove of tree canopies, the plaza features sculptural basalt rock seating that recalls the boulder outcrops of the north shore landscape. Angled strips of paver bands activate the corner with movement, inviting social interaction and engaging play.

SYMBIOSIS & SYNERGY BETWEEN RETAIL & STREET LIFE: CREATING A VIBRANT EDGE


Large panels of linear unit pavers, tree canopies, and seating facing the commercial edge activate the retail frontage of the building. The designed dimensions of the street facing landscape accentuate each storefront, allowing patio chairs to spill out towards the street that creates a vibrant street front with visual interest.


Corner rain gardens per CNV standards add a highly-regarded ecological value to the site that directly benefits local residents and the environment. These elements of quality detailing enhances the public realm.


RESIDENTIAL ENTRY INFUSED IN NATURE


Lush, soft planting along the residential lobby beautifully shades the arrival entry experience of residents. Set back from the street, the lobby is embedded amongst trees and comfortable wooden seating. Strips of feature outcrop paving bands run along the floor, creating a sense of momentum that guides and leads the dweller into the landscape and building. Inspired by the concept of a lush oasis in the city, the plantings and paving at the entry zone adds an element of prestige and sophistication to the residential complex, as the immersive arrival/departure experience at the lobby becomes a feature every resident is proud to call home.













2305 Hemlock St, Vancouver BC, V6H 2V1 T 604 681 3303 F 604 681 3307 www.connectla.ca

CONNECT LANDSCAPE ARCHITECTURE INC.

DOES NOT GUARANTEE THE EXISTENCE,

LOCATION, AND ELEVATION OF UTILITIES AND /

OR CONCEALED STRUCTURES AT THE PROJECTION SITE

DETERMINING THE EXISTENCE, LOCATION, AND ELEVATION OF ALL UTILITIES AND / OR CONCEALED STRUCTURES, AND IS RESPONSIBLE FOR NOTIFYING THE APPROPRIATE COMPANY, DEPARTMENT OR PERSON(S) OF ITS INTENTION TO CARRY OUT ITS OPERATIONS.

Lonsdale Ave & E 17th St

ISSUED FOR REZONING

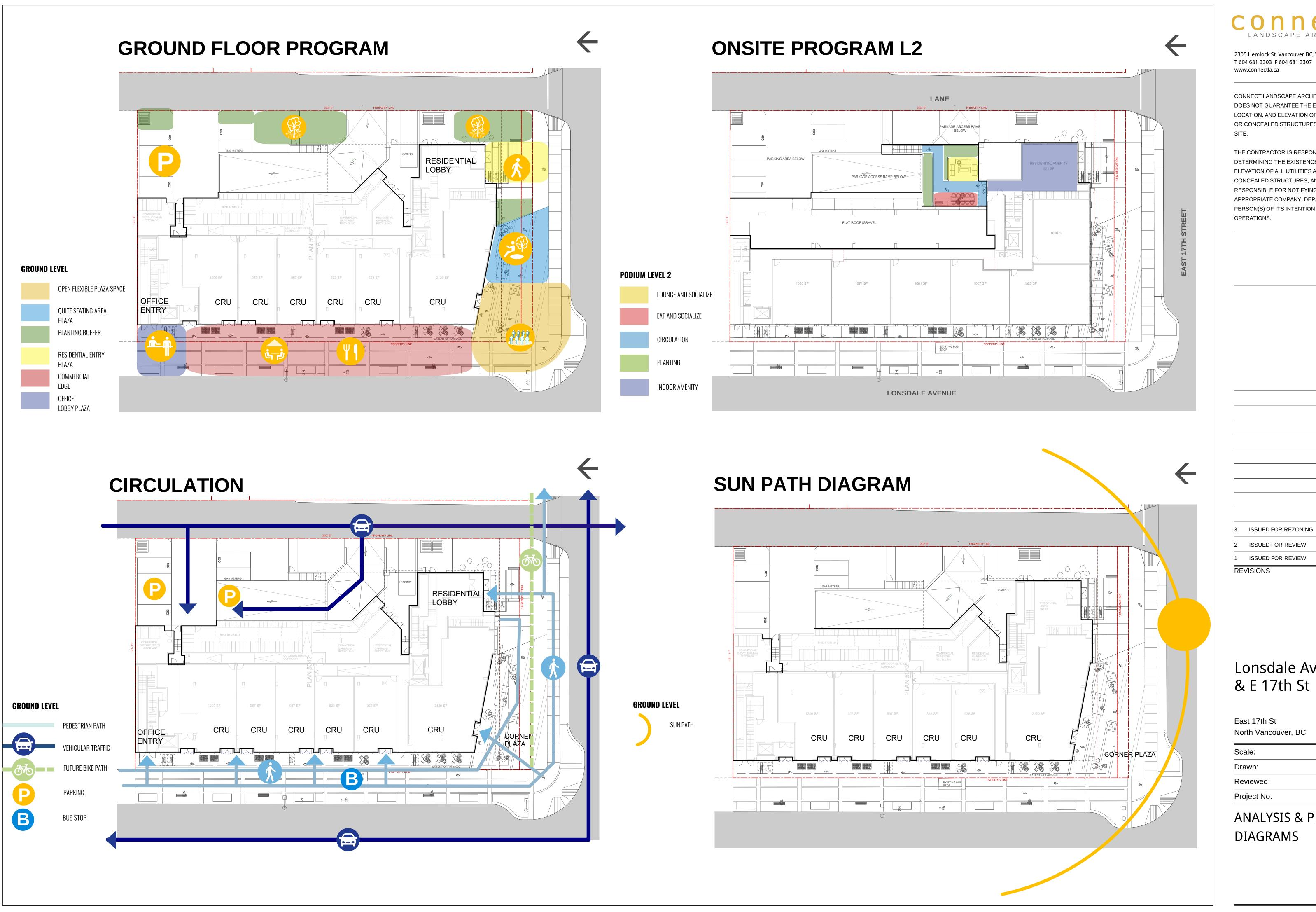
ISSUED FOR REVIEW

ISSUED FOR REVIEW

East 17th St North Vancouver, BC

Scale: NTS
Drawn: MR
Reviewed: DS
Project No. 06-729

INSPIRATION & DESIGN PRINCIPLES





CONNECT LANDSCAPE ARCHITECTURE INC. DOES NOT GUARANTEE THE EXISTENCE, LOCATION, AND ELEVATION OF UTILITIES AND / OR CONCEALED STRUCTURES AT THE PROJECT

THE CONTRACTOR IS RESPONSIBLE FOR DETERMINING THE EXISTENCE, LOCATION, AND ELEVATION OF ALL UTILITIES AND / OR CONCEALED STRUCTURES, AND IS RESPONSIBLE FOR NOTIFYING THE APPROPRIATE COMPANY, DEPARTMENT OR PERSON(S) OF ITS INTENTION TO CARRY OUT ITS OPERATIONS.

Lonsdale Ave & E 17th St

East 17th St North Vancouver, BC

Scale:	NTS
Drawn:	MR
Reviewed:	DS
Project No.	06-729

ANALYSIS & PROGRAM DIAGRAMS





CONNECT LANDSCAPE ARCHITECTURE INC. DOES NOT GUARANTEE THE EXISTENCE, LOCATION, AND ELEVATION OF UTILITIES AND / OR CONCEALED STRUCTURES AT THE PROJECT

THE CONTRACTOR IS RESPONSIBLE FOR DETERMINING THE EXISTENCE, LOCATION, AND ELEVATION OF ALL UTILITIES AND / OR CONCEALED STRUCTURES, AND IS RESPONSIBLE FOR NOTIFYING THE APPROPRIATE COMPANY, DEPARTMENT OR PERSON(S) OF ITS INTENTION TO CARRY OUT ITS OPERATIONS.

Lonsdale Ave & E 17th St

ISSUED FOR REVIEW

East 17th St North Vancouver, BC

cale:	1:100
rawn:	MR
eviewed:	DS
roject No.	06-729

SITE PLAN

20-12-22

20-12-16





CONNECT LANDSCAPE ARCHITECTURE INC. DOES NOT GUARANTEE THE EXISTENCE, LOCATION, AND ELEVATION OF UTILITIES AND / OR CONCEALED STRUCTURES AT THE PROJECT

THE CONTRACTOR IS RESPONSIBLE FOR DETERMINING THE EXISTENCE, LOCATION, AND ELEVATION OF ALL UTILITIES AND / OR CONCEALED STRUCTURES, AND IS RESPONSIBLE FOR NOTIFYING THE APPROPRIATE COMPANY, DEPARTMENT OR PERSON(S) OF ITS INTENTION TO CARRY OUT ITS OPERATIONS.

Lonsdale Ave & E 17th St

East 17th St North Vancouver, BC

scale:	1:100
rawn:	MR
eviewed:	DS
roject No.	06-729

LANDSCAPE PLAN LEVEL 2

20-12-22

20-12-16





CONNECT LANDSCAPE ARCHITECTURE INC. DOES NOT GUARANTEE THE EXISTENCE, LOCATION, AND ELEVATION OF UTILITIES AND / OR CONCEALED STRUCTURES AT THE PROJECT

THE CONTRACTOR IS RESPONSIBLE FOR DETERMINING THE EXISTENCE, LOCATION, AND ELEVATION OF ALL UTILITIES AND / OR CONCEALED STRUCTURES, AND IS RESPONSIBLE FOR NOTIFYING THE APPROPRIATE COMPANY, DEPARTMENT OR PERSON(S) OF ITS INTENTION TO CARRY OUT ITS OPERATIONS.

Lonsdale Ave & E 17th St


East 17th St North Vancouver, BC


Scale:	1:10
Drawn:	М
Reviewed:	D
Project No.	06-72

PLAZA RENDERING

20-12-22

20-12-16













PLANT LIST



\bigotimes	131	Comas Sensea Reiseyr "	Reisey Realwigged Bogwood	NO. Z FOL	ooonini O.C.	rully established
+	19	Ilex crenata 'Compacta'	Compact Japanese Holly	No. 3 Pot	600mm O.C.	fully established
	20	Nandina domestica 'Gulfstream'	Gulfstream Nandina	No. 2 Pot	600mm O.C.	fully established
	20	Skimmia japonica 'Rubellla'	Japanese Skimmia	No. 2 Pot	600mm O.C.	fully established
	86	Rhododendron 'Ken Janek' *	Ken Janek Rhododendron	No. 2 Pot	750mm O.C.	fully established
\triangle	27	Rhododendron 'Mardi Gras' *	Mardi Gras Rhododendron	No. 3 Pot	900mm O.C.	fully established
\odot	52	Sarcococca hookeriana humilis *	Dwarf Sweet box	No. 2 Pot	450mm O.C.	fully established
\odot	66	Skimmia japonica 'Rubellla'	Japanese Skimmia	No. 2 Pot	600mm O.C.	fully established
••	99	Vaccinium ovatum * #	Evergreen Huckleberry	No. 3 Pot	750mm O.C.	fully established
	PEREN	INIALS AND GRASSES				
\oplus	23	Hakonechloa macra 'Aurea'	Golden Japanese Forest Grass	No. 1 Pot	380mm O.C.	fully established
٥	84	Liriope muscari 'Big Blue' *	Big Blue Lilyturf	No. 1 Pot	300mm O.C.	fully established
\bigoplus	19	Brunnera macrophylla 'Jack Frost' *	Siberian Bugloss Jack Frost	No. 1 Pot	300mm O.C.	fully established
	GROU	NDCOVERS				
	52	Arctostaphylos uva-ursi * #	Kinnikinnick	4" (10cm) Pot	350mm O.C.	fully established
\(\frac{1}{4} \\ \frac{1}{4} \\ \\ \\ \\ \\ \\ \\ \\ \\ \\ \\ \\ \\	104	Frageria chiloensis * #	Beach Strawberry	4" (10cm) Pot	350mm O.C.	fully established

RAIN GARDEN

KAIN GARDEN		DANDLIN				
		Carex flacca	Blue-Green Sedge	4" (10cm) Pot	300mm O.C.	fully established
P	þ o o	Carex grayi	Gray Sedge	4" (10cm) Pot	450mm O.C.	fully established
		Carex obnupta	Slough Sedge	4" (10cm) Pot	450mm O.C.	fully established
	TOTAL AREA: 32.4m2	Cornus sericea 'Kelseyi'	Kelsey's Dwarf Red-Osier Dogwood	No. 3 Pot	600mm O.C.	fully established
		Hemerocallis 'Precious d'Oro'	Day Lily	4" (10cm) Pot	380mm O.C.	fully established
		Iris sibirica	Siberian Iris	4" (10cm) Pot	380mm O.C.	fully established
		Iris versicolor	Blue Flag Iris	4" (10cm) Pot	380mm O.C.	fully established
		Nepeta faassenii 'Walker's Low'	Walker's Low Catmint	4" (10cm) Pot	380mm O.C.	fully established
		Petasites palmatus 'Golden Palms'	Golden Coltsfoot	4" (10cm) Pot	450mm O.C.	fully established
		Spiraea japonica 'Little Princess'	Little Princess Spiraea	No. 2 Pot	450mm O.C.	fully established

NOTES:

* Indicates pollinator/bird friendly plants

Indicates native plants

PLANTING NOTES

1. ALL PLANTING SHALL BE IN ACCORDANCE WITH BC LANDSCAPE STANDARD, AND CANADIAN LANDSCAPE STANDARDS LATEST EDITION.

2. ALL TREE AND SHRUB BEDS ARE TO BE MULCHED WITH 50mm OF 2 MEDIUM FINE MULCH, LESS THAN 50mm DIAMETER.

3. ALL LANDSCAPE AREAS TO BE IRRIGATED WITH HIGH EFFICIENCY IRRIGATION SYSTEM.

4. OFFSITE LANDSCAPE TO BE IRRIGATED TO CNV STANDARDS.

5. All OFFSITE TREES TO HAVE MINIMUM OF 15m3 SOIL VOLUME.



2305 Hemlock St, Vancouver BC, V6H 2V1 T 604 681 3303 F 604 681 3307 www.connectla.ca

CONNECT LANDSCAPE ARCHITECTURE INC.
DOES NOT GUARANTEE THE EXISTENCE,
LOCATION, AND ELEVATION OF UTILITIES AND /
OR CONCEALED STRUCTURES AT THE PROJECT
SITE.

THE CONTRACTOR IS RESPONSIBLE FOR
DETERMINING THE EXISTENCE, LOCATION, AND
ELEVATION OF ALL UTILITIES AND / OR
CONCEALED STRUCTURES, AND IS
RESPONSIBLE FOR NOTIFYING THE
APPROPRIATE COMPANY, DEPARTMENT OR
PERSON(S) OF ITS INTENTION TO CARRY OUT ITS
OPERATIONS.

Lonsdale Ave & E 17th St

3 ISSUED FOR REZONING

2 ISSUED FOR REVIEW

1 ISSUED FOR REVIEW

REVISIONS

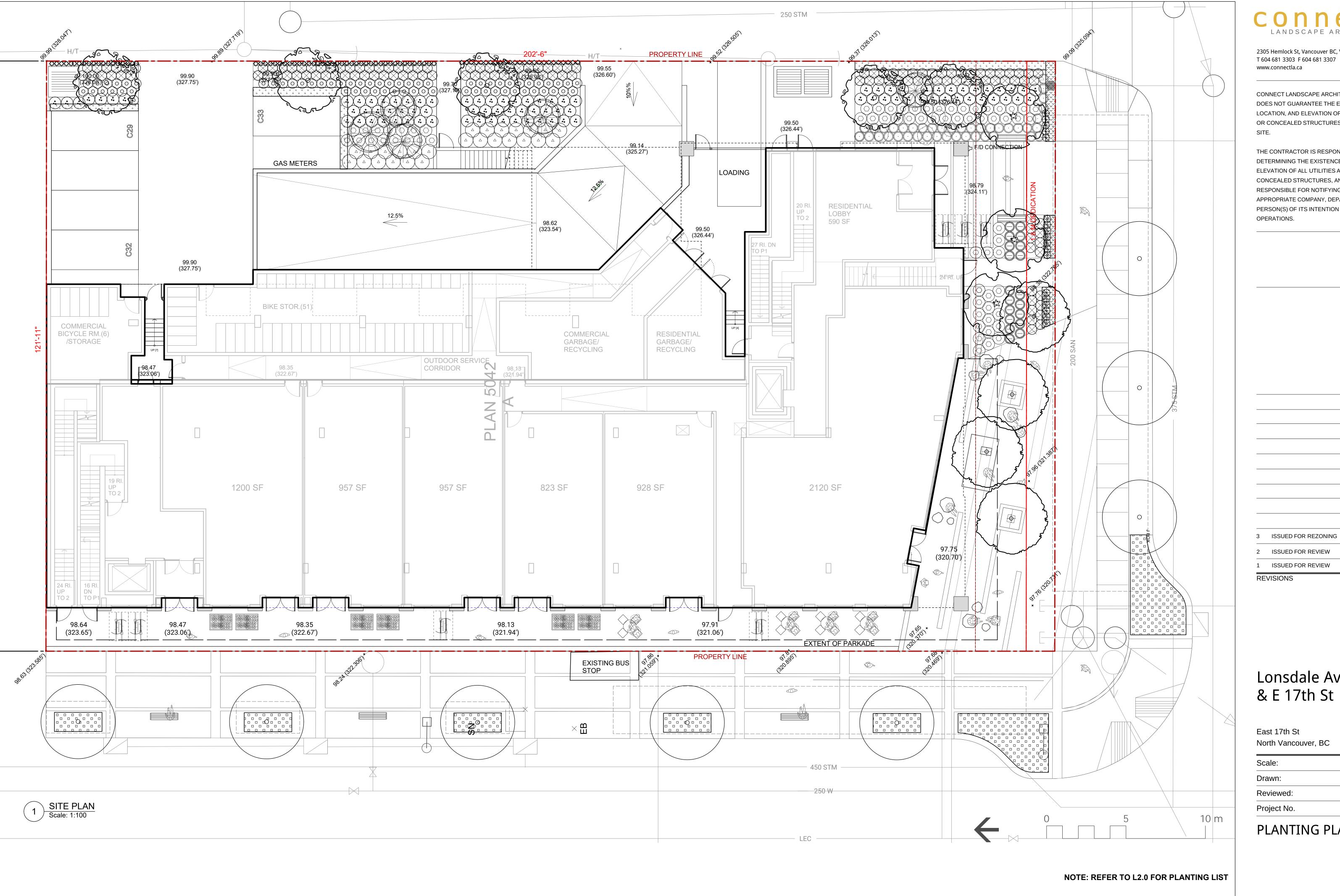
East 17th St North Vancouver, BC

Scale:	1:100
Drawn:	MR
Reviewed:	DS
Project No.	06-729

PLANT MATERIALS

20-12-22

20-12-16



CONNECT LANDSCAPE ARCHITECTURE INC. DOES NOT GUARANTEE THE EXISTENCE, LOCATION, AND ELEVATION OF UTILITIES AND / OR CONCEALED STRUCTURES AT THE PROJECT

THE CONTRACTOR IS RESPONSIBLE FOR DETERMINING THE EXISTENCE, LOCATION, AND ELEVATION OF ALL UTILITIES AND / OR CONCEALED STRUCTURES, AND IS RESPONSIBLE FOR NOTIFYING THE APPROPRIATE COMPANY, DEPARTMENT OR PERSON(S) OF ITS INTENTION TO CARRY OUT ITS OPERATIONS.

Lonsdale Ave & E 17th St

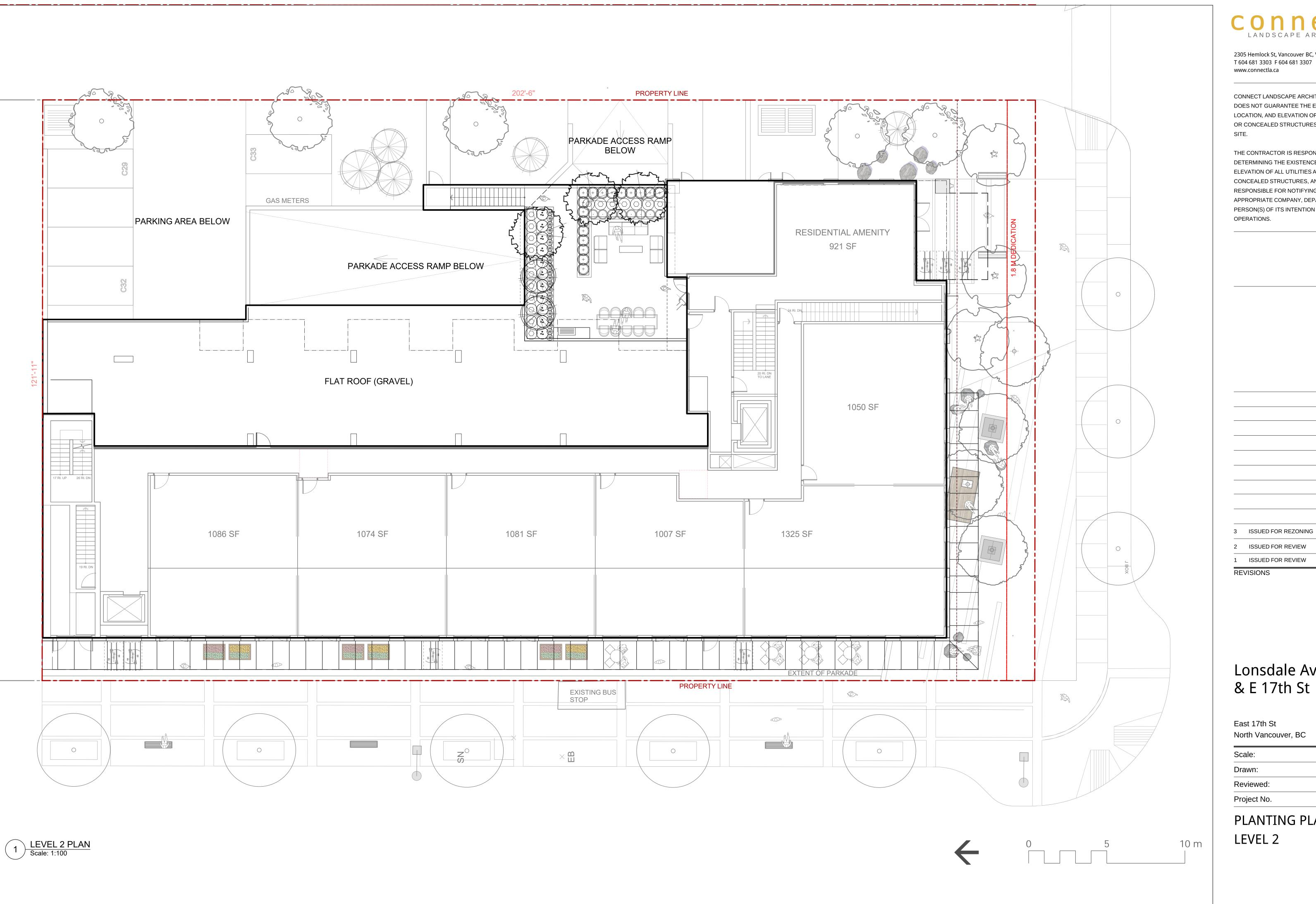
East 17th St North Vancouver, BC

cale:	1:150
Prawn:	MR
eviewed:	DS
roject No.	06-729

PLANTING PLAN

20-12-22

20-12-16





CONNECT LANDSCAPE ARCHITECTURE INC. DOES NOT GUARANTEE THE EXISTENCE, LOCATION, AND ELEVATION OF UTILITIES AND / OR CONCEALED STRUCTURES AT THE PROJECT

THE CONTRACTOR IS RESPONSIBLE FOR DETERMINING THE EXISTENCE, LOCATION, AND ELEVATION OF ALL UTILITIES AND / OR CONCEALED STRUCTURES, AND IS RESPONSIBLE FOR NOTIFYING THE APPROPRIATE COMPANY, DEPARTMENT OR PERSON(S) OF ITS INTENTION TO CARRY OUT ITS OPERATIONS.

Lonsdale Ave & E 17th St

East 17th St North Vancouver, BC

Scale:	1:100
Drawn:	MR
Reviewed:	DS
Project No.	06-729


PLANTING PLAN LEVEL 2


20-12-22

20-12-16
















CONNECT LANDSCAPE ARCHITECTURE INC.
DOES NOT GUARANTEE THE EXISTENCE,
LOCATION, AND ELEVATION OF UTILITIES AND /
OR CONCEALED STRUCTURES AT THE PROJECT
SITE.

THE CONTRACTOR IS RESPONSIBLE FOR
DETERMINING THE EXISTENCE, LOCATION, AND
ELEVATION OF ALL UTILITIES AND / OR
CONCEALED STRUCTURES, AND IS
RESPONSIBLE FOR NOTIFYING THE
APPROPRIATE COMPANY, DEPARTMENT OR
PERSON(S) OF ITS INTENTION TO CARRY OUT ITS
OPERATIONS.

Lonsdale Ave

& E 17th St

3 ISSUED FOR REZONING

2 ISSUED FOR REVIEW

1 ISSUED FOR REVIEW

REVISIONS

East 17th St North Vancouver, BC

Scale: NTS
Drawn: MR
Reviewed: DS
Project No. 06-729

GROUND LEVEL PRECEDENTS

20-12-22


20-12-16


MATERIALS & FURNISHING


- 1. CIP CONCRETE W/ SAWCUT NATURAL BROOM FINISH
- 2. GROUND LEVEL PAVER (TYPE 1)
 BROADWAY PLANK
 CHARCOAL, STERLING AND NATURAL
- 3. BASALT FEATURE SLAB PAVER (TYPE 3)
 BASALT SLAB
- 4. EXPOSED AGGREGATE PAVING
- **5. BIKE RACK**MAGLIN ICONIC
 CHARCOAL POWDERCOAT FINISH
- 6. WOODEN BENCH AT RES. ENTRY PLAZA
 PARALLEL BY LANDSCAPEFORMS
- 7. FEATURE BASALT SEATING
 LOCALLY SOURCED BASALT ROCKS
- 8. RAISED WOODEN DECK PLANTER
- 9. ROUND DECORATIVE ROCK
- 10. TABLE AND BENCHES
 WOOD WITH ALUMINUM
- 11. BOLLARD LIGHTS

























2305 Hemlock St, Vancouver BC, V6H 2V1 T 604 681 3303 F 604 681 3307 www.connectla.ca

CONNECT LANDSCAPE ARCHITECTURE INC.
DOES NOT GUARANTEE THE EXISTENCE,
LOCATION, AND ELEVATION OF UTILITIES AND /
OR CONCEALED STRUCTURES AT THE PROJECT
SITE.

THE CONTRACTOR IS RESPONSIBLE FOR
DETERMINING THE EXISTENCE, LOCATION, AND
ELEVATION OF ALL UTILITIES AND / OR
CONCEALED STRUCTURES, AND IS
RESPONSIBLE FOR NOTIFYING THE
APPROPRIATE COMPANY, DEPARTMENT OR
PERSON(S) OF ITS INTENTION TO CARRY OUT ITS
OPERATIONS.

Lonsdale Ave & E 17th St

3 ISSUED FOR REZONING

2 ISSUED FOR REVIEW

1 ISSUED FOR REVIEW

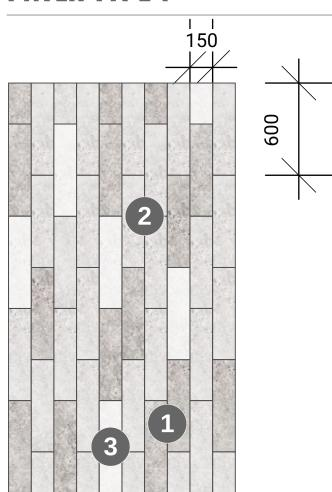
REVISIONS

East 17th St North Vancouver, BC

scale:	NTS
Prawn:	MR
eviewed:	DS
roject No.	06-729

MATERIALS & FURNISHINGS





Broadway Planks 100mm 23.62" X 5.91" X 3.94" 600 X 150 X 100 MM


FINISH TYPE 1 : CHARCOAL

FINISH TYPE 2 : NATURAL

FINISH TYPE 3 : STERLING



Charcoal



Natural



Ster

L3.1

20-12-22

20-12-16